

No.21 (A858) & Rivervalley - Aerial Photograph

No.21 (A858) & Rivervalley - Aerial Photograph with ZTV




## Scale 1:5,000 @ A3

© Crown copyright. All rights reserved. Licence number 0100031673.

1 - 8 turbines may be theoretically visible
9 - 17 turbines may be theoretically visible
18 - 26 turbines may be theoretically visible
27 - 35 turbines may be theoretically visible
Maximum Field of View (FoV) if all turbines were visible

## Note:

Note: This drawing is based on a computer generated Zone of Theoretical Visibility (ZTV). The areas shown indicate the maximum theoretical visibility of the proposed turbines using Aerial Photography Derived 2m DSM height data only. The ZTV calculation only takes into account any surface features such as trees and buildings within the Aerial Photography Derived 2m DSM boundaries. The ZTV also includes an adjustment that allows for the Curvature and Light Refraction of the Earth.

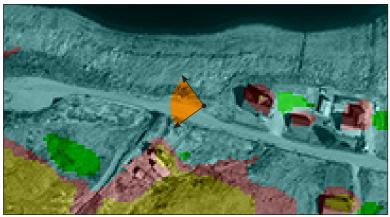


• • •






90° Indicative Photowire from Viewpoint Location



Map of Viewpoint Location





No.21 (A858)

Note:

The terrain data used to produce the wireline does not take into account the screening effects of any localised landform, vegetation and built-form.